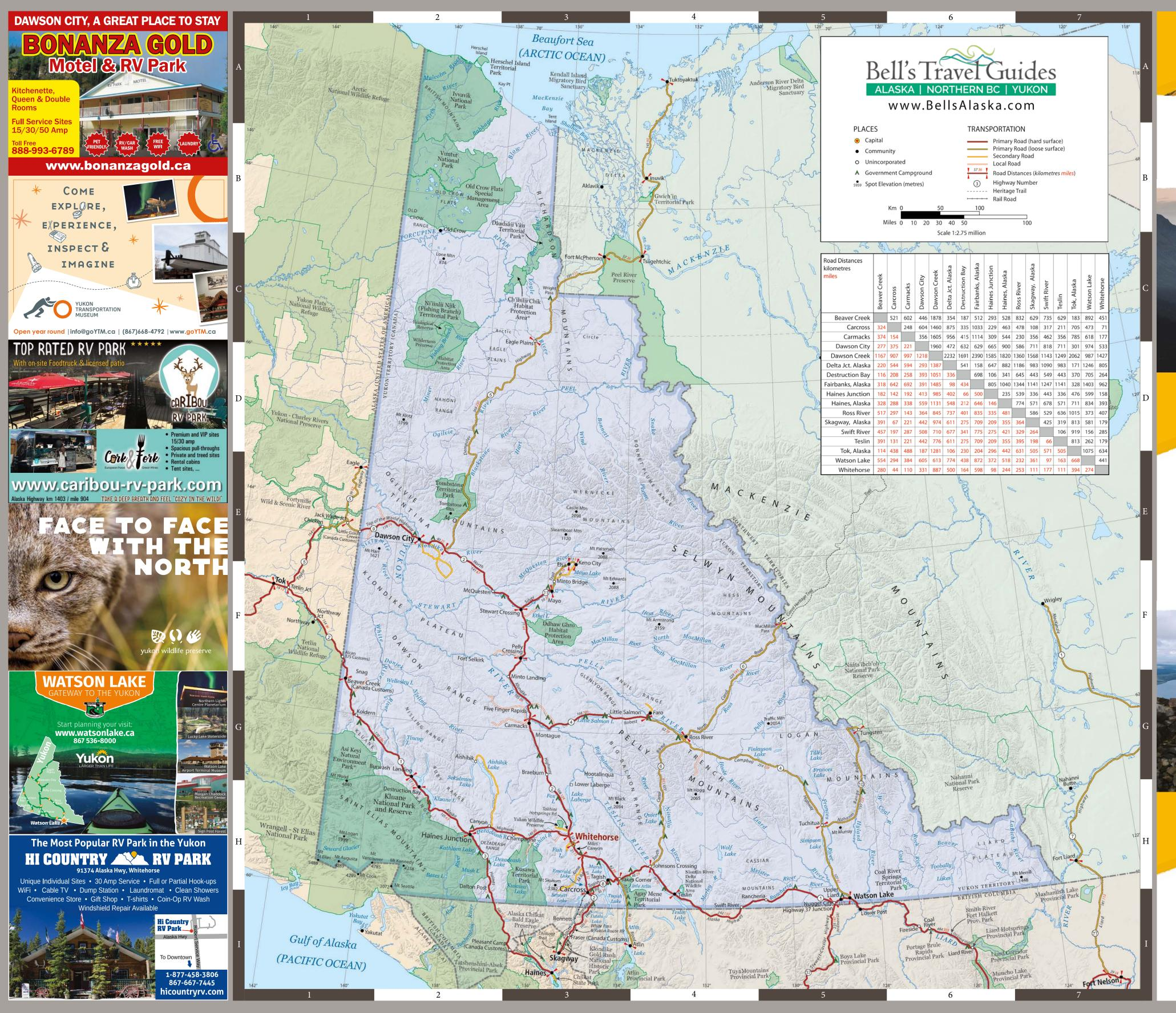
2024 FREE

Bell's Travel Guides

YUKON HIGHWAY MAP



YUKON - BRITISH COLUMBIA ALASKA - WASHINGTON









#exploreyukon

Follow us on Facebook, Instagram and YouTube for travel tips and awe-inspiring pics. Don't forget to contribute your own uniquely Yukon photos by using #exploreyukon for a chance to be featured on our feeds.

7 photo-op destinations

- Miles Canyon H3
 Midnight Dome, Dawson City E2 3. Kluane National Park and Reserve **H2**
- 4. Emerald Lake **H3**
- 5. Five Finger Rapids **G3**
- 6. Tombstone Territorial Park **E2**
- 7. Haines Highway **H2**
- TRAVELYUKON.COM/PHOTOSPOTS

3 key tips for road trips

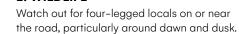
1. SUPPLIES You may have to travel long distances between



gas stations and food stops, so fill 'er up and stock up on snacks when you can. No hangry driving, please.

Keep your distance and avoid lingering.

2. WILDLIFE



3. NAVIGATION



No cell service in some locations means, "goodbye Google Maps." Keep a compass

handy and use this map to mark your routes.



Download the Yukon Sights and Sites app.
Think of it as your virtual guide to real
campgrounds, real wildlife viewing and
real points of interest.

4 unique Yukon experiences checklist

We double dare you to give these a try:



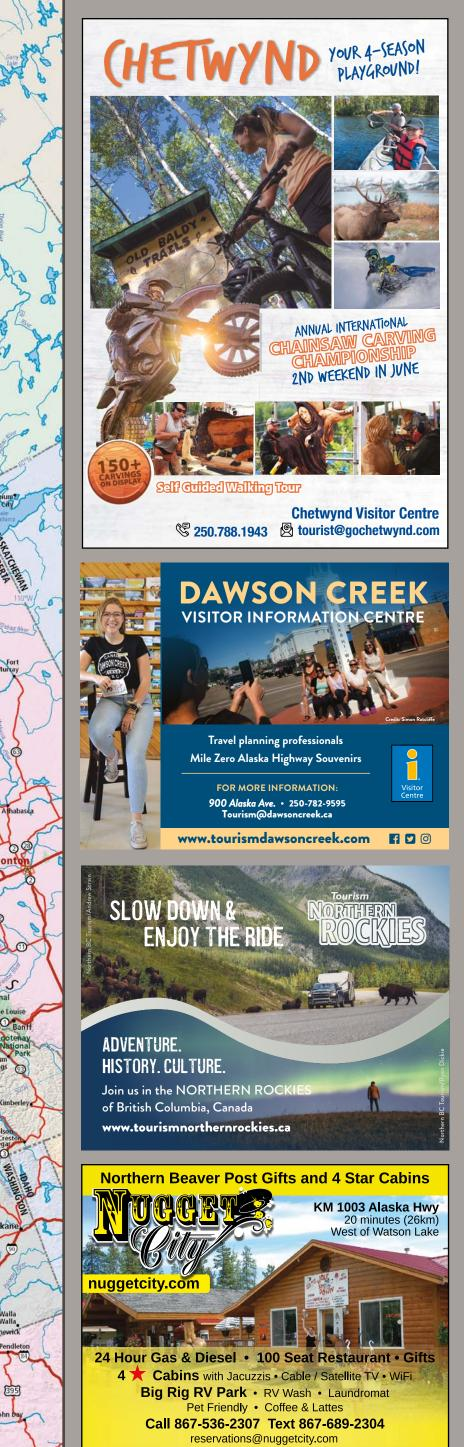
- □ Swig a Sour Toe Cocktail in Dawson City **E2**
- Get lost in a Sign Post Forest at Watson Lake **I5**
- Cross into the Arctic Circle on the legendary Dempster Highway C3
- Sandboard down the dunes of the world's smallest desert near Carcross **H3**

TRAVELYUKON.COM/EXPERIENCES














LUMELSTUDIOS.COM